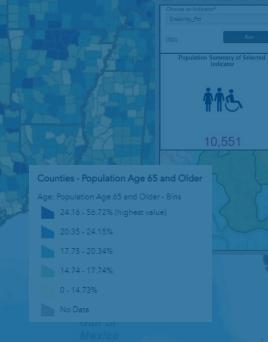

Resilience Analysis and Planning Tool (RAPT)

Community of Practice Webinar- January 2023
National Integration Center - Technical Assistance



Hermosillo Chihuahua Torreón





RAPT Webinar Schedule

- RAPT overview
 - RAPT updates in 2022
- Interactive demonstration
 - RAPT functionality and data
 - Poll questions for participants
- RAPT support for hurricane response operations
 - Hurricane lan- Florida
 - Deployed FEMA staff experience
- Questions and Connecting



RAPT helps you <u>VISUALIZE</u> and <u>ANALYZE</u> data for all phases of emergency management.



People and Community



Infrastructure



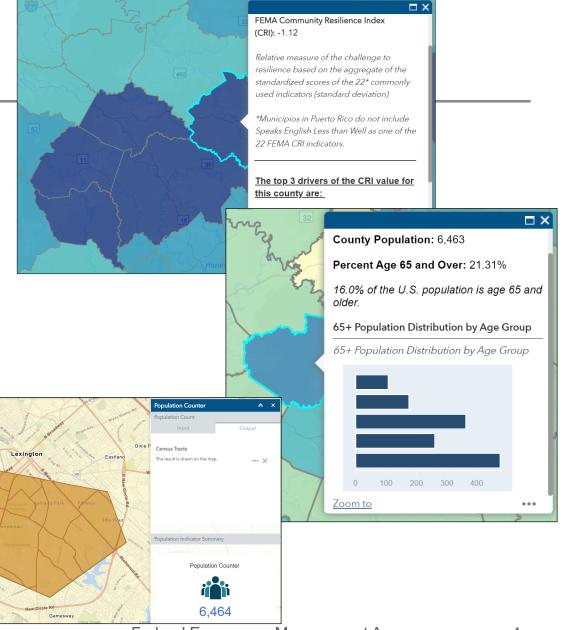
Hazards, Weather, Risk

- RAPT gives <u>everyone</u> a free, no-login required GIS capability.
- Over 100 pre-loaded GIS layers are easy to toggle on and off.
- <u>Pop-up boxes</u> with additional data information.
- Easy to use <u>analysis tools</u>: Incident Analysis, Population Counter, Filter.
- Add Data layers from ArcGIS Online, URLs or local files.
- Print or download results to spreadsheets.

RAPT Update 2022

- Developed new FEMA Community Resilience Index (CRI): county and census tracts
- Updated Data
 - ACS 5-yr estimates (2016-2020)
 - Pop-up Visualizations
- Analysis Tools
 - Filter, Incident Analysis, Population Counter
- RAPT Resource Center
 - Use Cases
 - Data Sources and FAQs
 - Instructional Video and User Guide





2023 RAPT Data Layers: People and Community

Population Characteristics

- Population without a High School Education
- Population 65 and Older
- Population with a Disability
- Population by Race and Hispanic Origin

Household Characteristics

- Households without a Vehicle
- Households with Limited English
- Single-Parent Households
- Households without a Smartphone
- Households without Broadband Subscription

Housing

- Mobile Homes as Percentage of Housing
- Owner-Occupied Housing
- Rental Housing Costs
- Residential Structures in SHFA with Flood Insurance



Healthcare

- Number of Hospitals
- Medical Professional Capacity
- Population without Health Insurance
- Medicare Recipients with Power-Dependent Devices

Economic

- Population Below Poverty Level
- Median Household Income
- Unemployed Labor Force
- Unemployed Women Labor Force
- Income Inequality
- Workforce in Predominant Sector

Connection to Community

- Presence of Civic and Social Organizations
- Population without Religious Affiliation
- Percentage of Inactive Voters
- Population Change





Infrastructure Layers: Homeland Infrastructure Foundation-Level Data Open

- Hospitals
- Nursing Homes
- Pharmacies
- Urgent Care Facilities
- Dialysis Centers
- Mobile Home Parks
- Fire Stations
- Local Law Enforcement Locations
- Public Health Departments
- 911 Service Area Boundaries
- SNAP Authorized Retailers

- Places of Worship
- Colleges and Universities
- Private Schools
- Public Schools
- Prison Boundaries
- Power Plants
- Electric Transmission Lines
- Wastewater Treatment Plants
- Solid Waste Landfills
- High-Hazard Dams









Hazards, Weather, Risk

- Live Stream Gauges
- Flood Hazard
- Hurricane Tracks (1990+)
- Historical Tornado Tracks
- Wildfires Current Incidents (Points)
- Wildfires Current incidents (Perimeters)
- Seismic Hazard
- National Risk Index Census Tracts
- Will Rogers
 World Airport

 MOORE

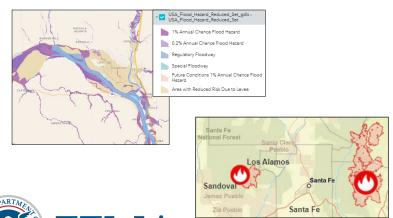
 This Wegnitude (FS)

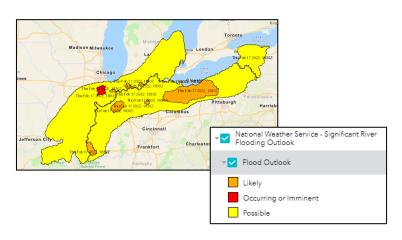
 5

 4

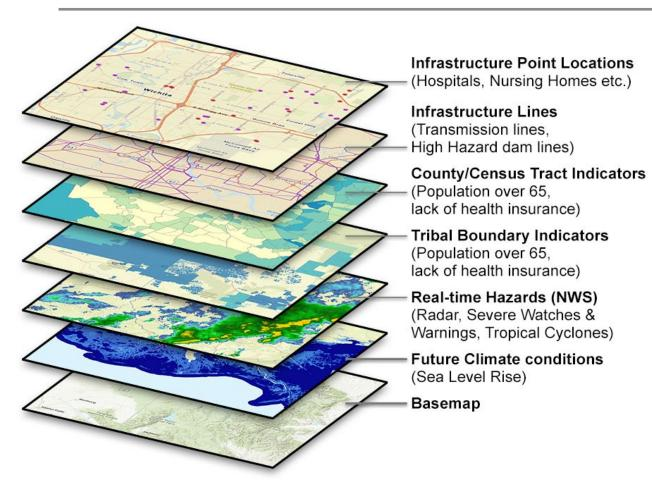


- NOAA Sea Level Rise (4-6 ft.)
- NWS Severe Weather Watches and Warnings
- NWS Severe Weather Outlook
- NWS Atlantic/Caribbean Tropical Cyclones
- NWS Eastern Pacific Tropical Cyclones
- NWS Excessive Rainfall Outlook
- NEXRAD Real-Time Weather Radar





RAPT Analysis through Layer Combinations

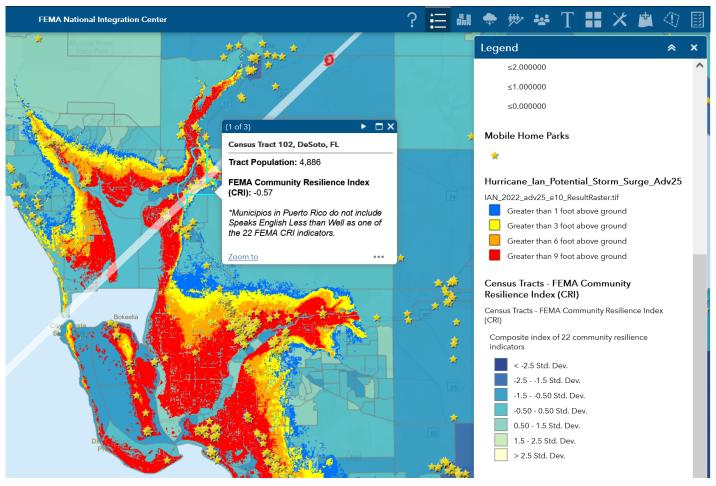


RAPT combines multiple data sets and analysis tools to support situational awareness for all phases of emergency management.



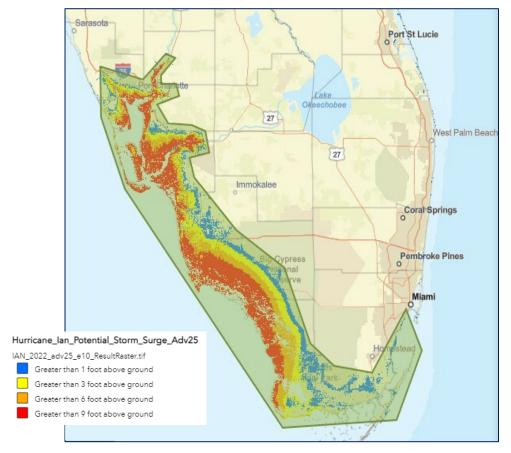


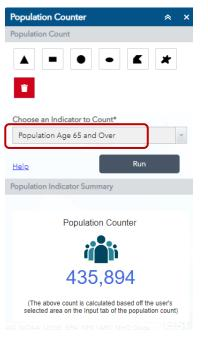
RAPT Support for Hurricane Response Operations

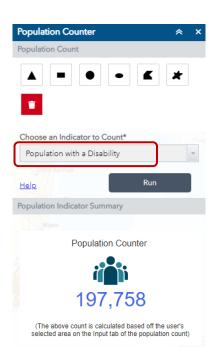




RAPT Support for Hurricane Response Operations







Population without HS Diploma
Population Unemployed
Population with a Disability
HH with Limited English
HH without a Vehicle
Population Age 65 and Over
Population without Health Insurance
Single Parent HH
HH without Smartphone
Population Living Below Poverty Level
Population Living in Mobile Homes
Total Population

